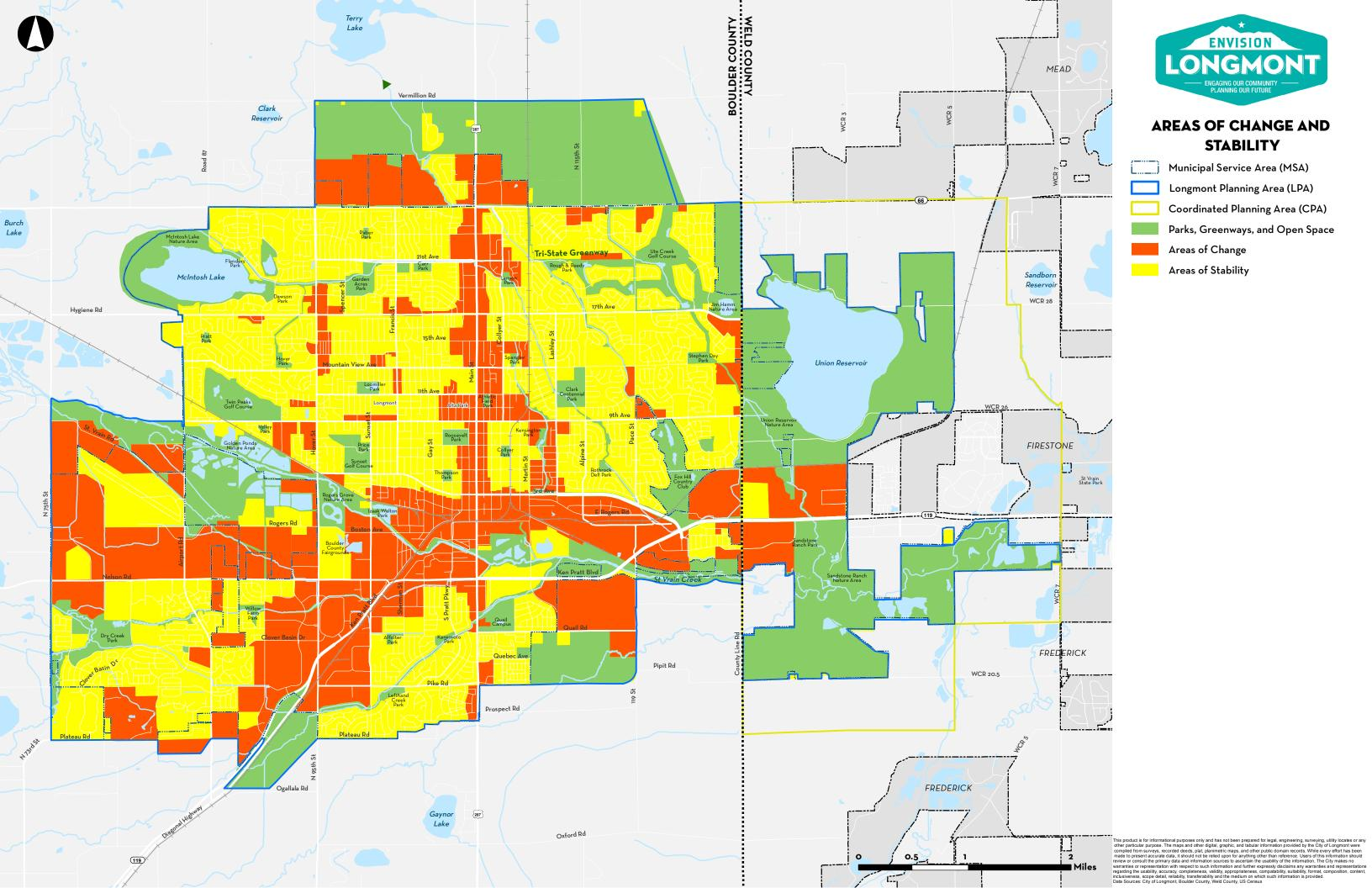
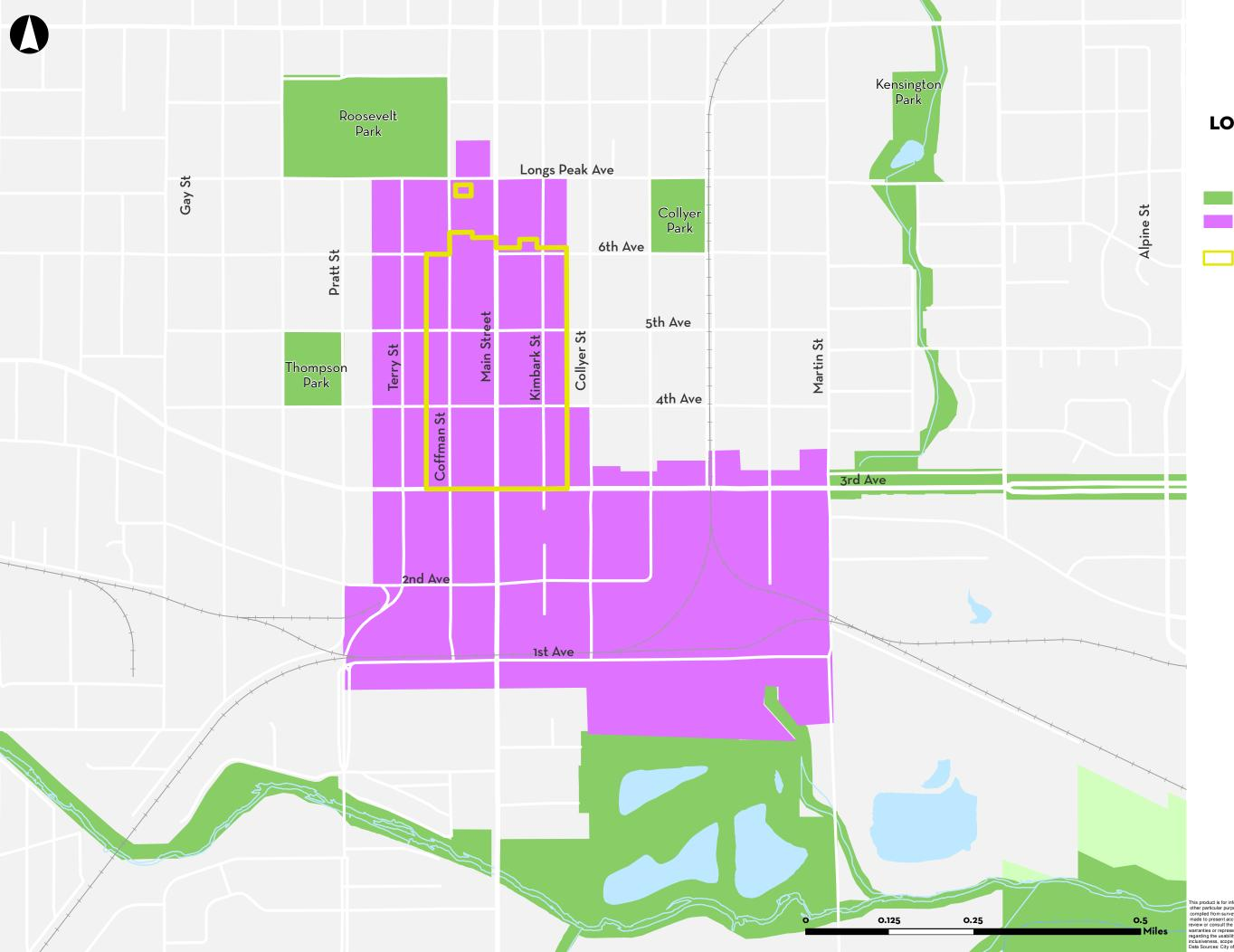


APPENDIX C: MAP ATLAS

June 2016









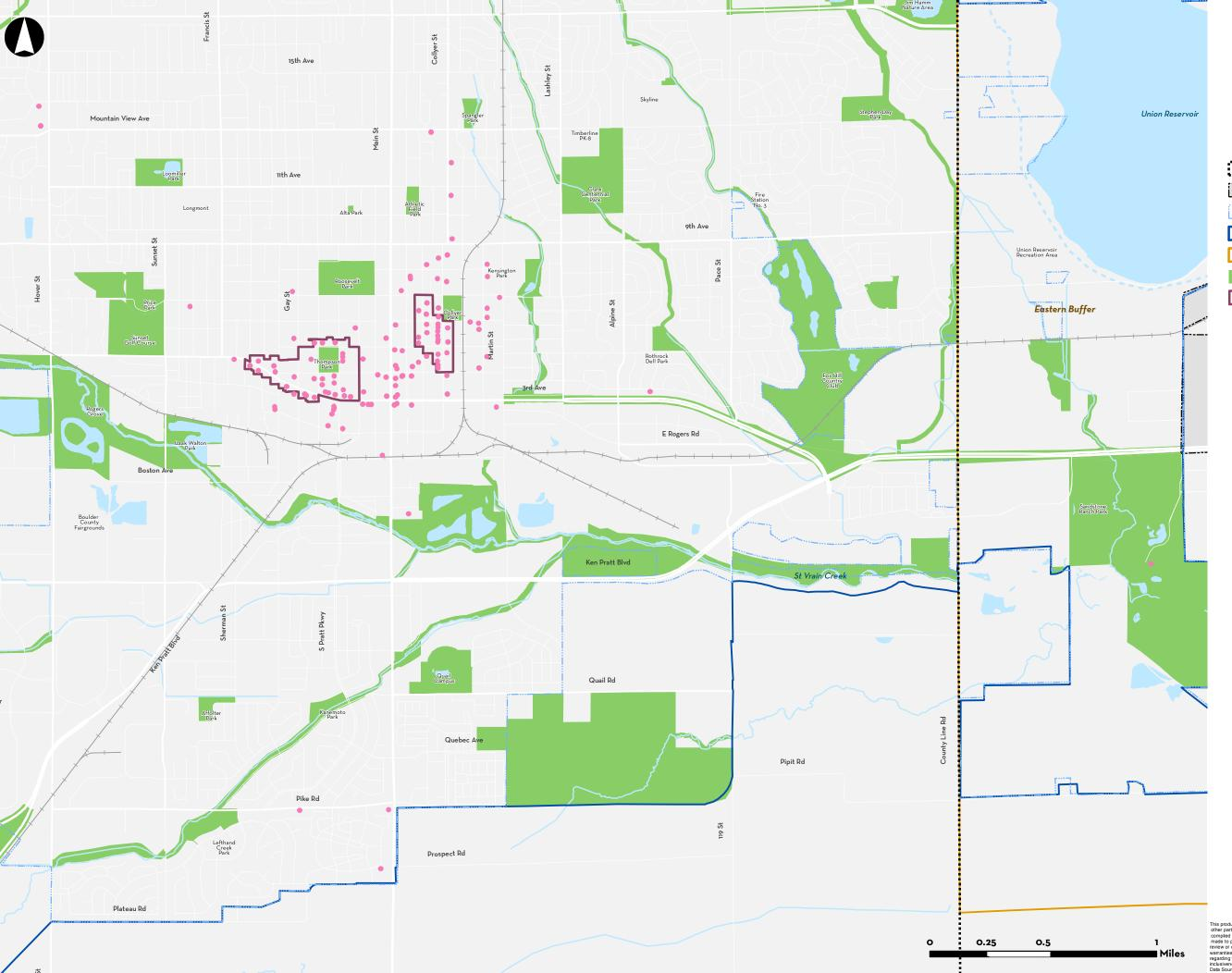
LONGMONT DOWNTOWN DEVELOPMENT AUTHORITY

Parks, Greenways, and Open Space

Longmont Downtown
Development Authority (LDDA)

General Improvement District No. 1

product is for informational purposes only and has not been prepared for legal, engineering, surveying, utility locates or any naticular purpose. The maps and other digital, angapits, and tabular information provided by the Cly of Longmont were plated from surveys, recordes deeds, plat, planimetric maps, and other public domain records. While every effort has been to present accurate data, it should not be relied upon for anything other than reference. Users of this information should we or consult the primary data and information sources to ascertain the usability of the information. The City makes no antites or representation with respect to such information and further expressly disclaims any warranties and representation did the presentation with respect to such information and further expressly disclaims any warranties and representation vidence of the presentation with respect to such information and further expressly disclaims any warranties and representation vidence of the presentation with respect to such information and further expressly disclaims any warranties and representation vidence and the presentation of the presentation of the presentation of the presentation with respect to such information and further expressly disclaims any warranties and representation vidence and the presentation of the presentation



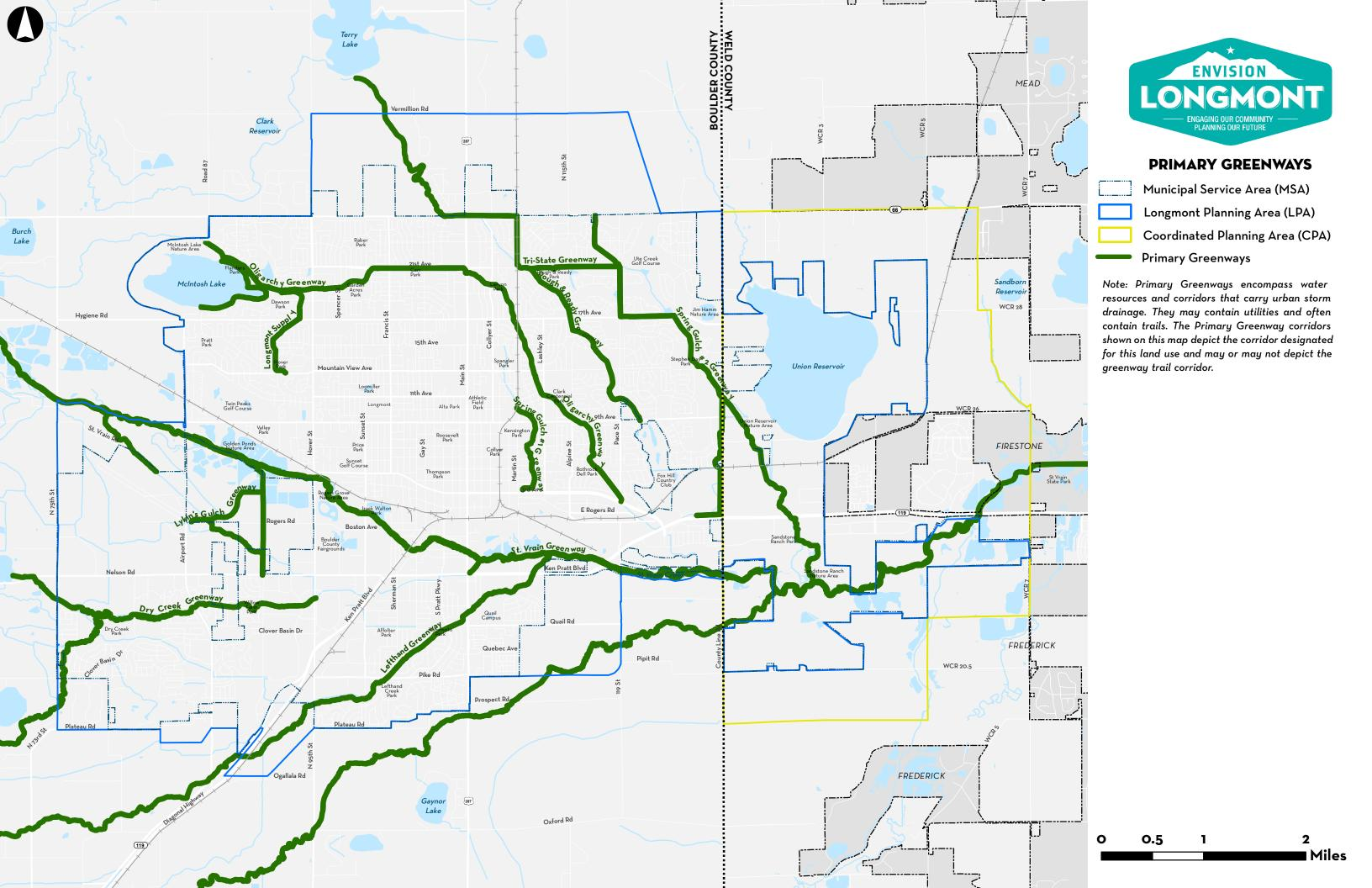


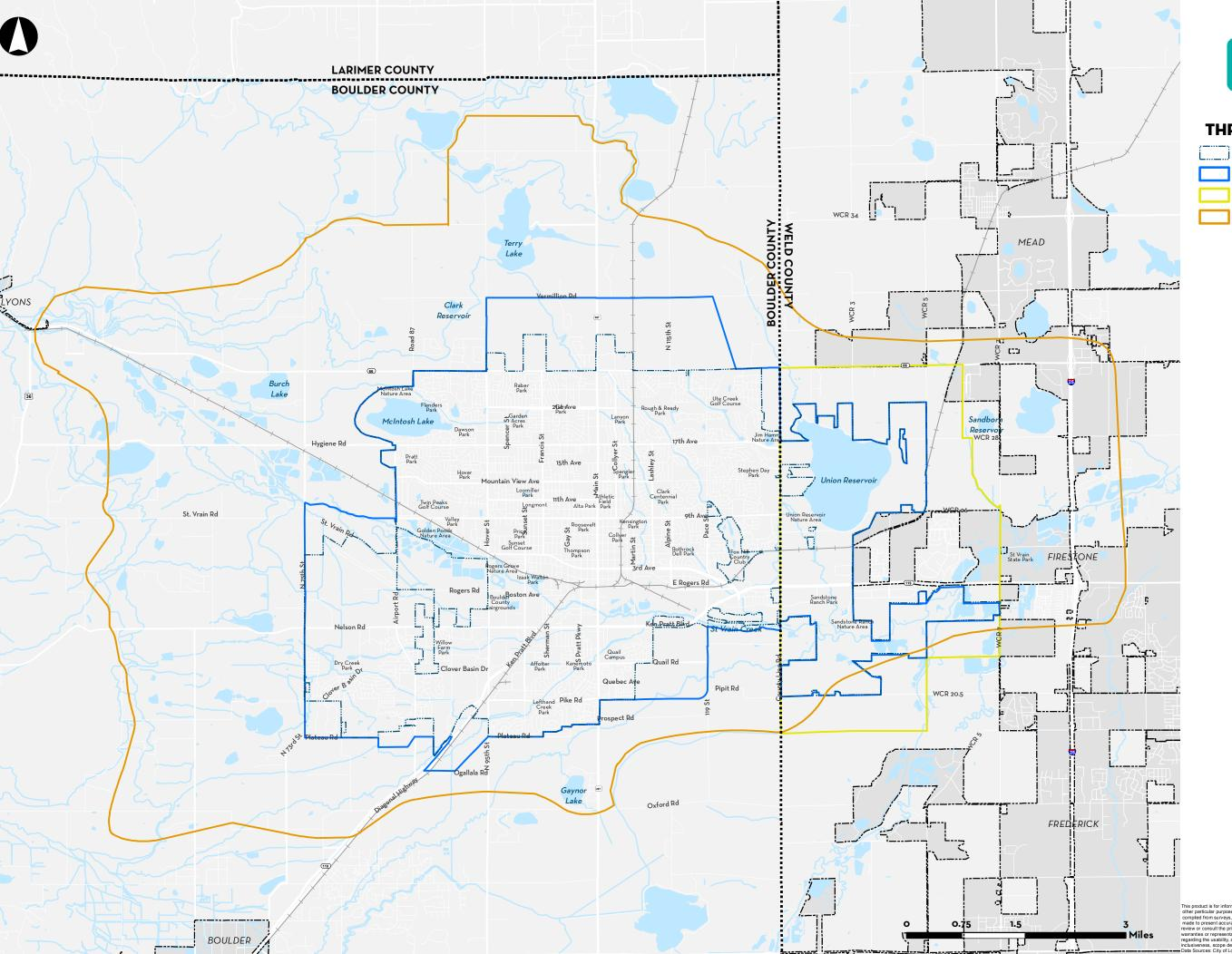
HISTORIC DISTRICTS

()	County Boundary
<u>[</u> j	Neighboring Municipalities
	Municipal Service Area (MSA)
	Longmont Planning Area (LPA)
	Coordinated Planning Area (CPA)
	Parks, Greenways, and Open Space
	Historic Districts

Historic Landmarks

product is for informational purposes only and has not been prepared for legal, engineering, surveying, utility locates or any er particular purpose. The maps and other digital, graphic, and tabular information provided by the City of Longmont were pipted from surveys, recorded deeds, plat, planimetric maps, and other public domain records. While every effort has been de to present accurate data, it should not be relied upon for anything other than reference. Users of this information should not be relied upon for anything other than reference. Users of this information. The City makes no exosult the primary data and information sources to ascertain the usability, of the information. The City makes no warned to the contraction of the provided provided the properties of the provided provided the provided provided the provided provided provided the provided provided







THREE-TIER PLANNING AREA

Municipal Service Area (MSA)

Longmont Planning Area (LPA)

Coordinated Planning Area (CPA)

St. Vrain Valley Planning Area (SVVPA)

just is for informational purposes only and has not been prepared for legal, engineering, surveying, utility tocates or riculary purpose. The maps and other digital, graphic, and tabular information provided by the City of Longmont we If from surveys, recorded, deads, plat, plannieric maps, and other public domain records. While every effort has be present accurate data, it should not be relied upon for anything other than reference. Users of this information sho consult the primary data and information sources to ascertain the usability of the information. The City makes no or representation with respect to such information and further expressly disclaims any warranties and represents the usability, accuracy, completeness, validity, appropriateness, compatability, suitability, format, composition, cor ress, scope detail, reliability, transferability and the medium on which such information is provided.

